

Cost Per Benefitted Receptor: \$17,957 **Cost Effective Stand Alone**

eri Benefitted Receptors: 52 Cost Per Benefitted Receptor: \$12,319 **Cost Effective Stand Alone**

250 Feet USDA-FSA-APFO NAIP MrSID Mosaic. 2012 Existing Noise Barrier

Cost Effective Noise Barrier Barrier Studied, Not Reasonable and Feasible Proposed Edge of Pavement

Huff & Huff, Inc.

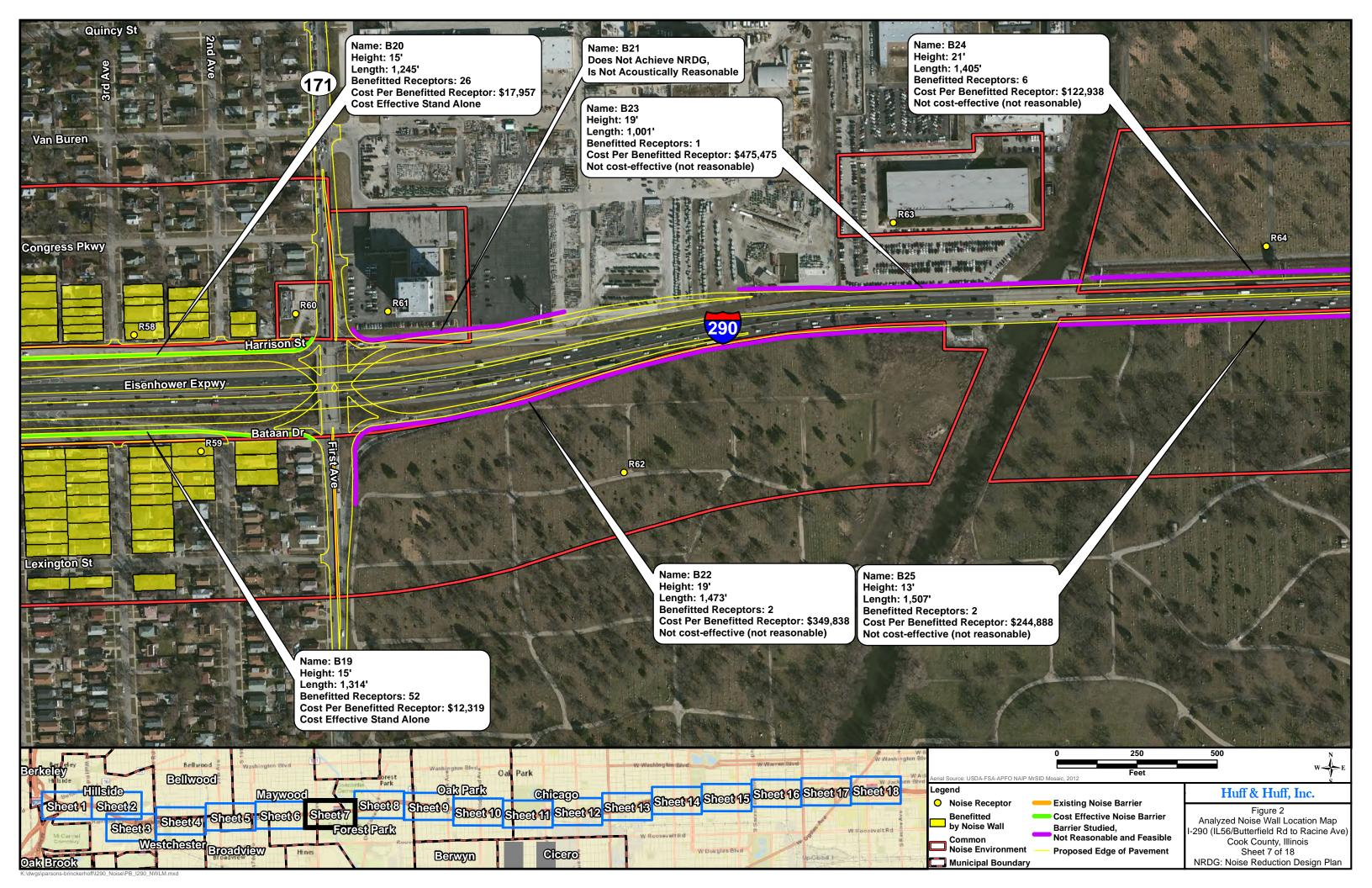
w

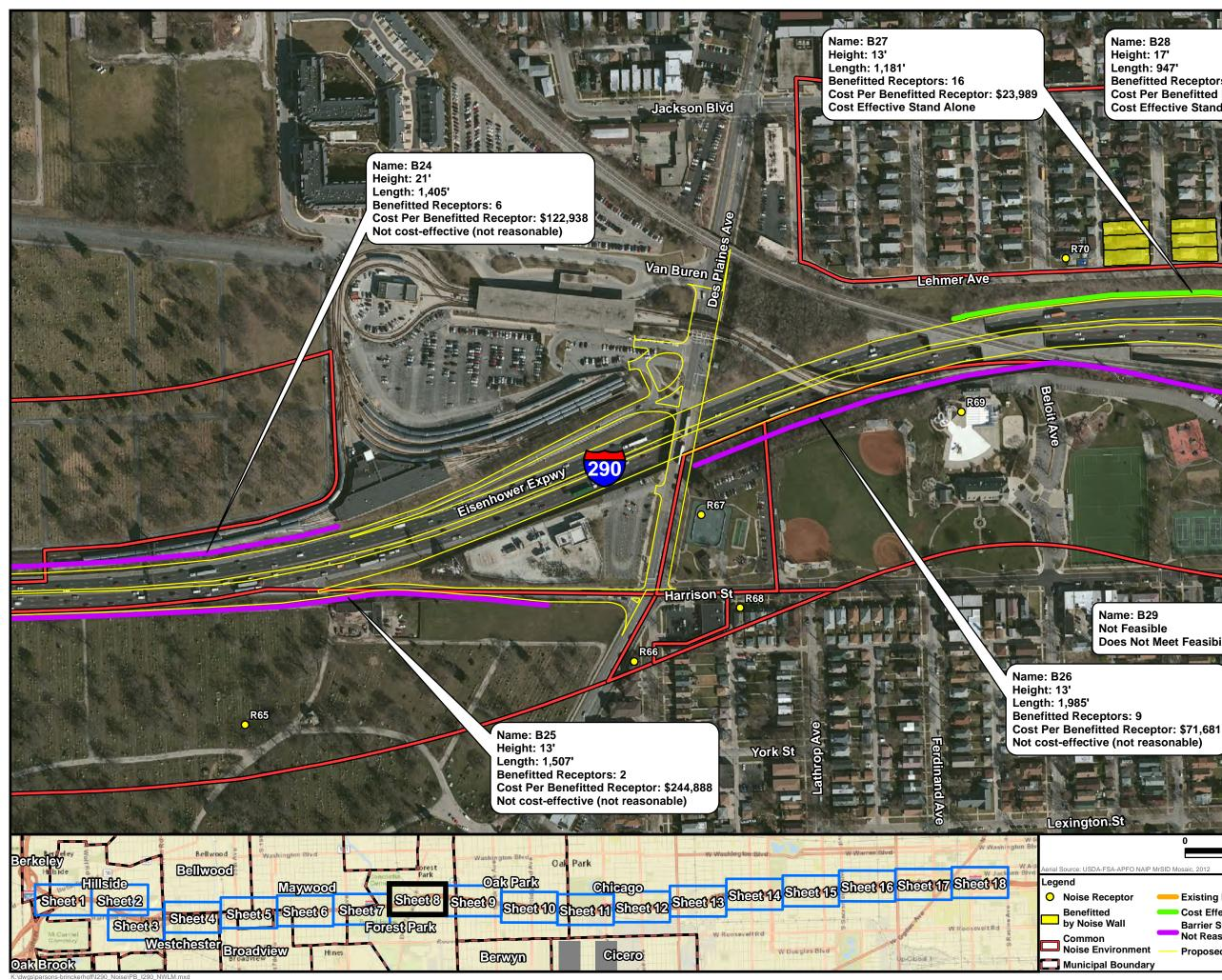
500

1.0

R57

Figure 2 Analyzed Noise Wall Location Map -290 (IL56/Butterfield Rd to Racine Ave) Cook County, Illinois Sheet 6 of 18 NRDG: Noise Reduction Design Plan





Name: B28 Height: 17' Length: 947' Benefitted Receptors: 29 Cost Per Benefitted Receptor: \$13,878 **Cost Effective Stand Alone**

Does Not Meet Feasibility Criterion

250

Feet

Existing Noise Barrier Cost Effective Noise Barrier Barrier Studied, Not Reasonable and Feasible

Proposed Edge of Pavement

Huff & Huff, Inc.

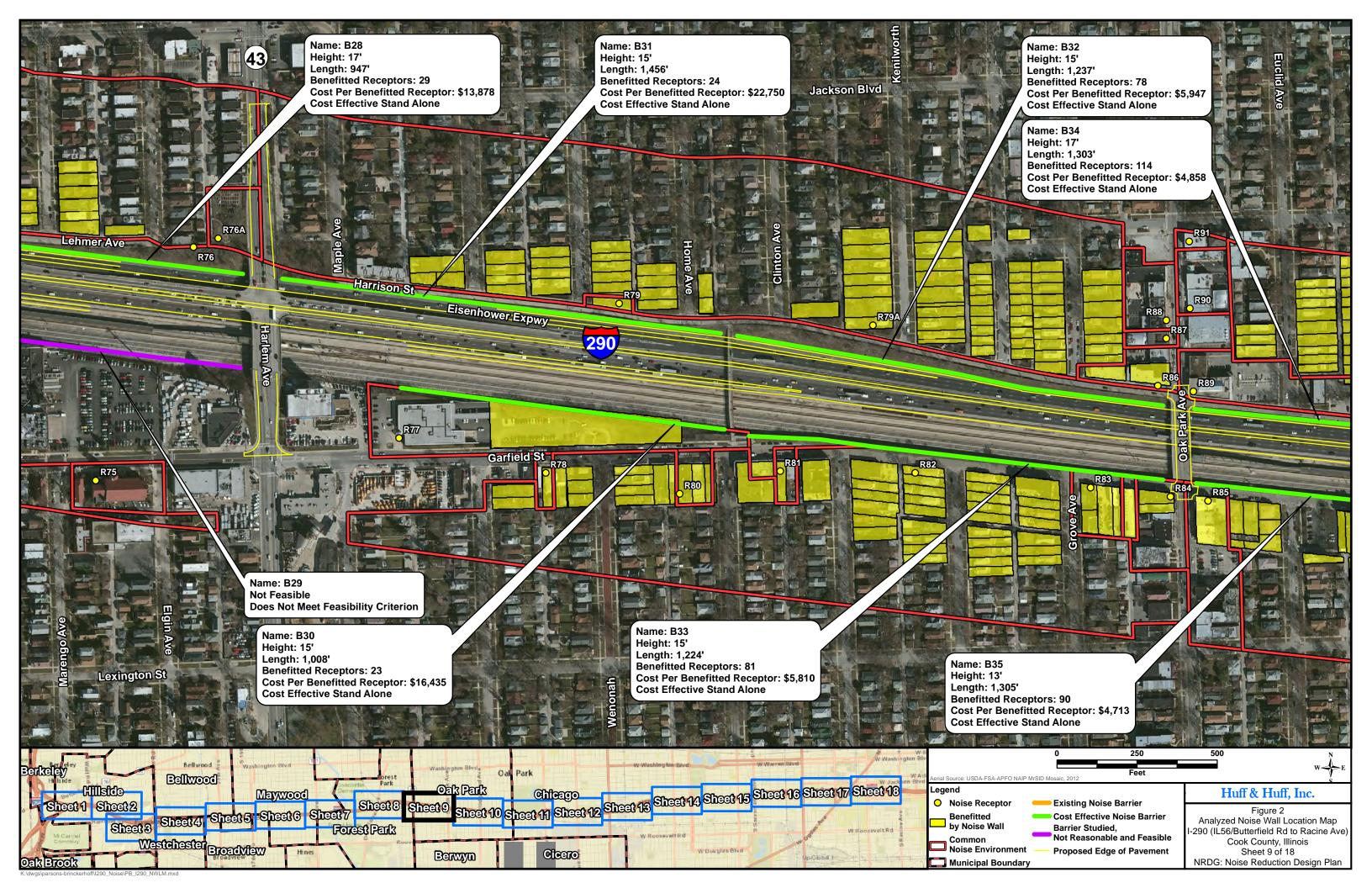
w

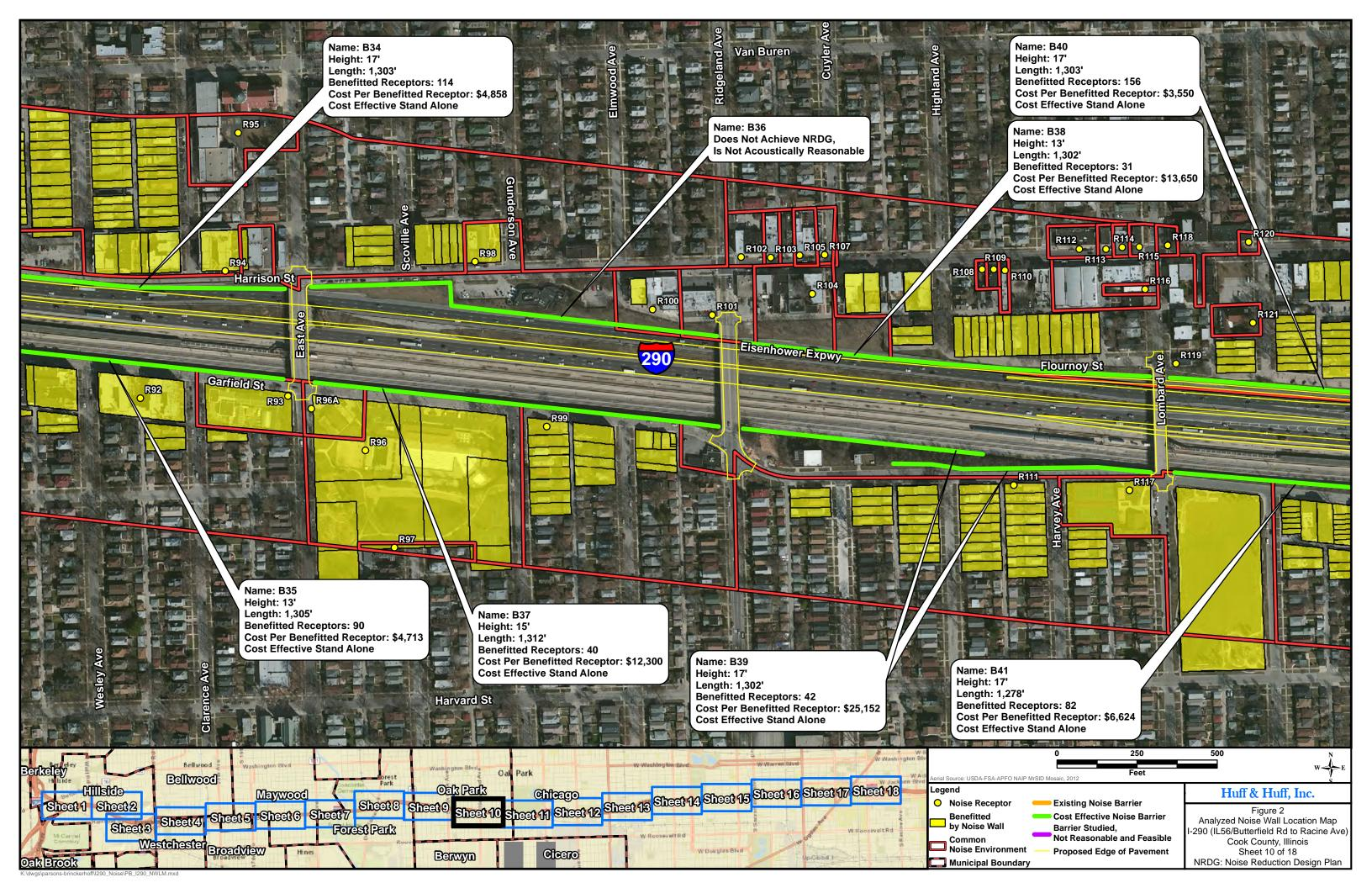
R7/S

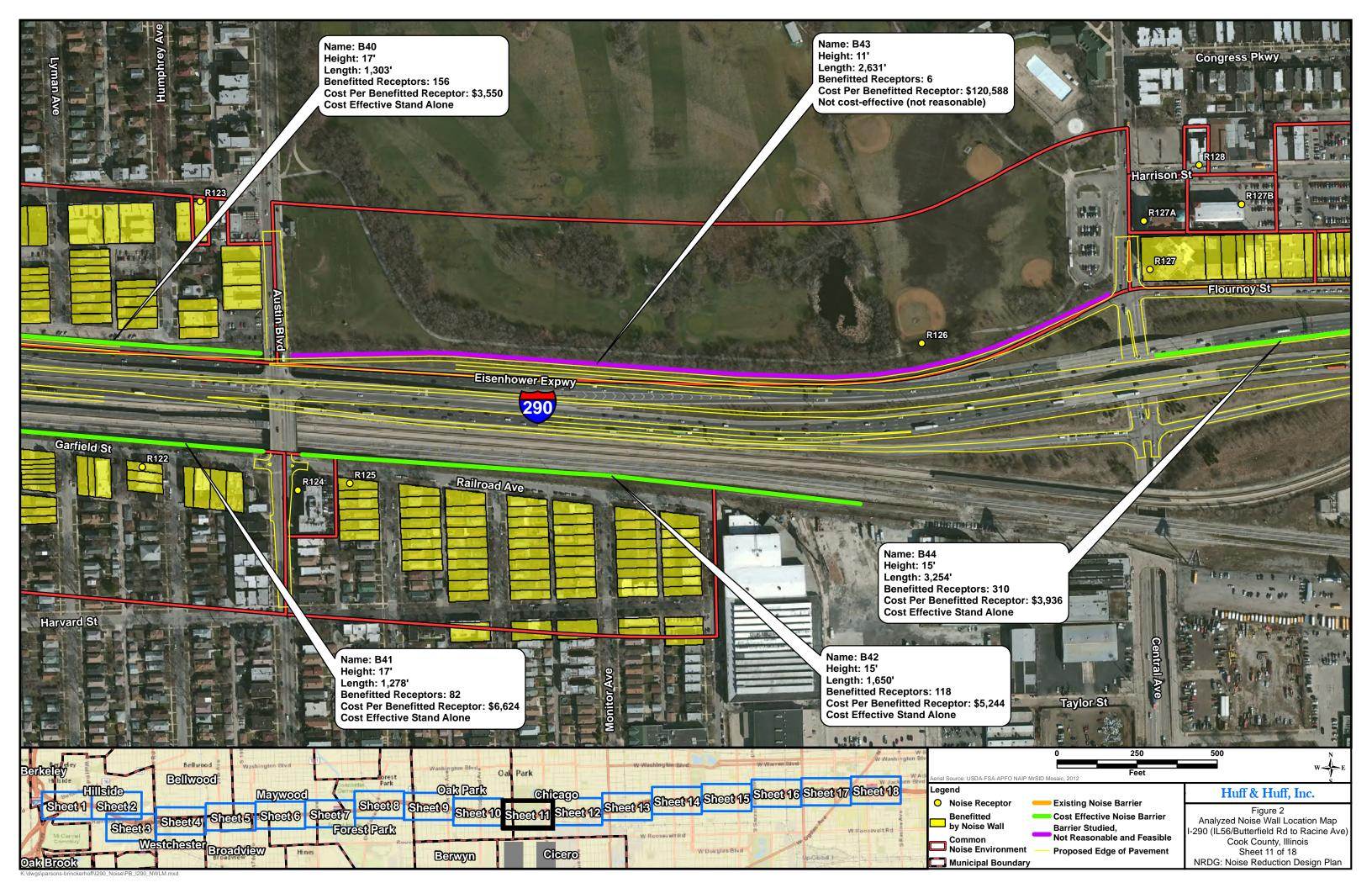
R7 0

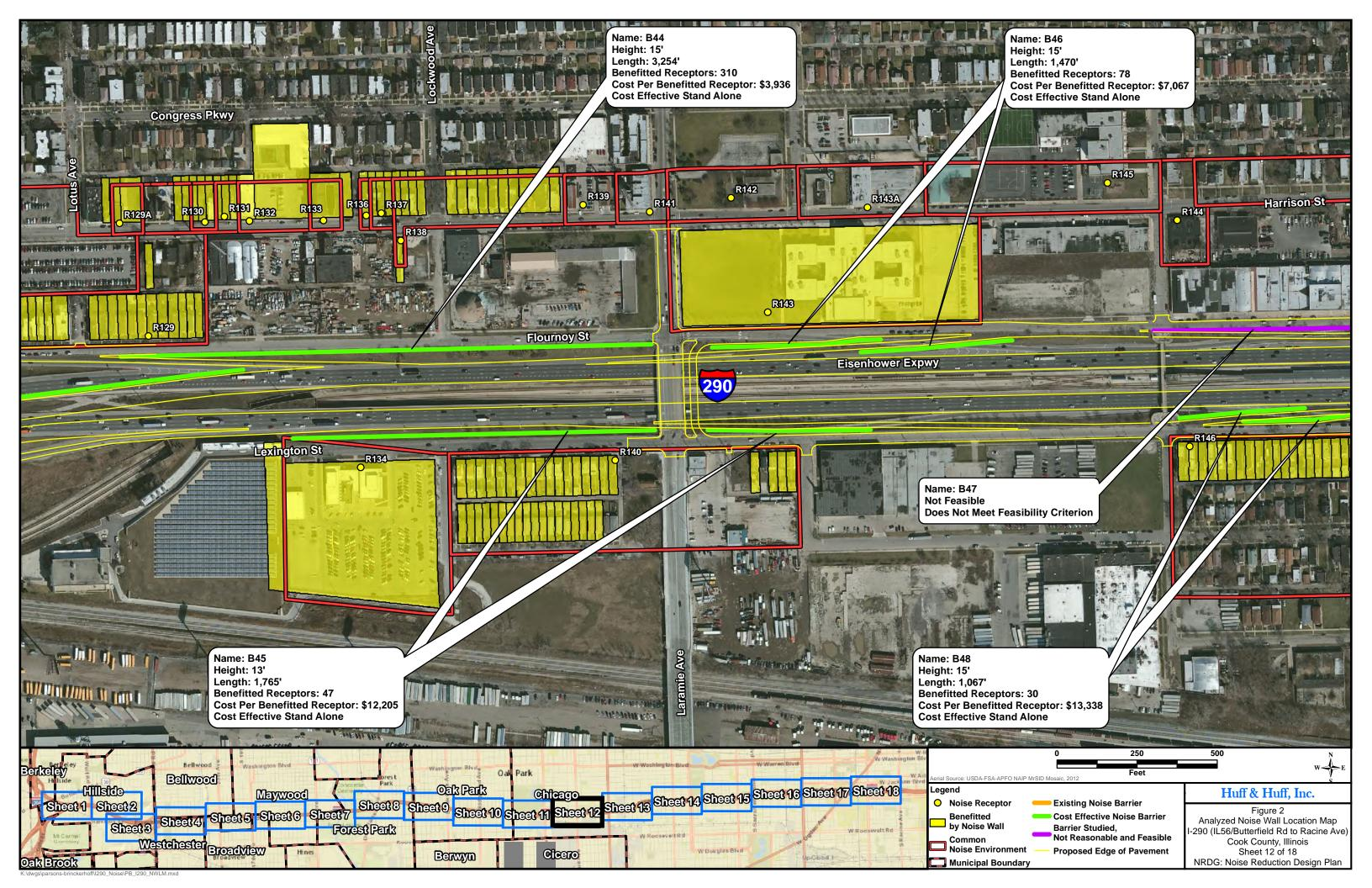
500

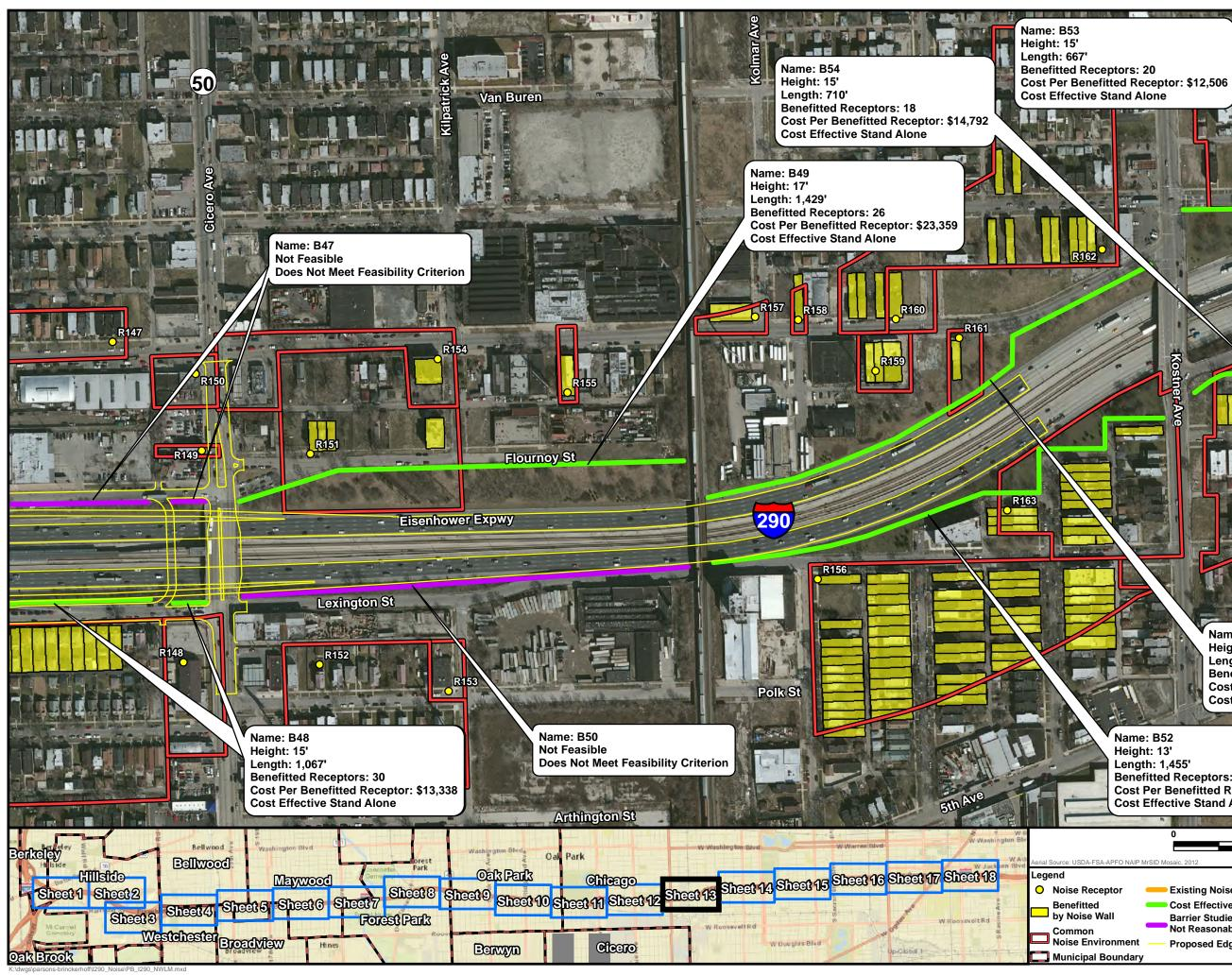
Figure 2 Analyzed Noise Wall Location Map -290 (IL56/Butterfield Rd to Racine Ave) Cook County, Illinois Sheet 8 of 18 NRDG: Noise Reduction Design Plan











Name: B51 Height: 15' Length: 1,464' **Benefitted Receptors: 36** Cost Per Benefitted Receptor: \$15,250 **Cost Effective Stand Alone**

Benefitted Receptors: 166 Cost Per Benefitted Receptor: \$2,849 **Cost Effective Stand Alone**

Feet Existing Noise Barrier Cost Effective Noise Barrier Barrier Studied, Not Reasonable and Feasible Proposed Edge of Pavement

250

Huff & Huff, Inc.

w

500

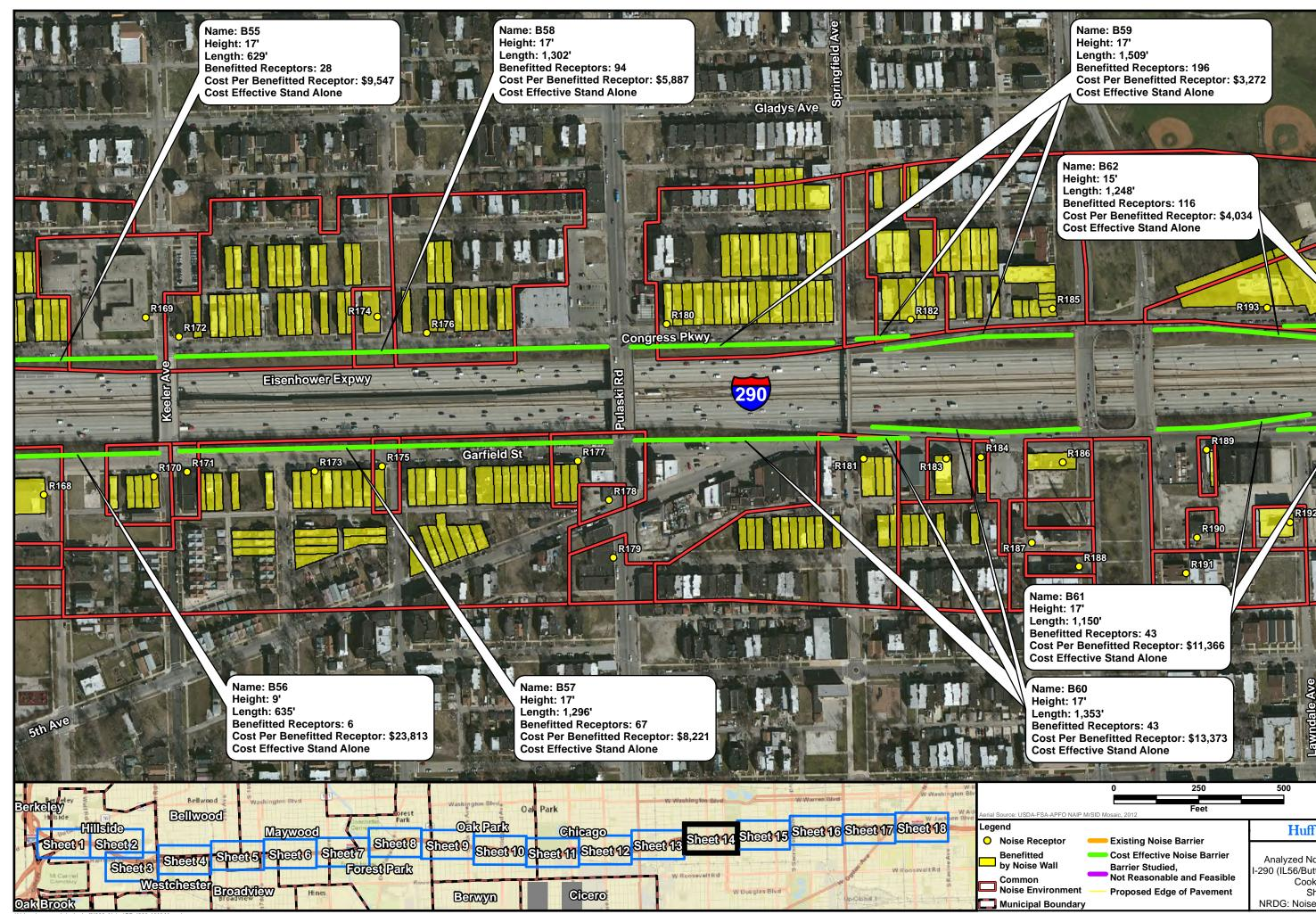
Congress Pkwy

R165

Harrison St

R167

Figure 2 Analyzed Noise Wall Location Map -290 (IL56/Butterfield Rd to Racine Ave) Cook County, Illinois Sheet 13 of 18 NRDG: Noise Reduction Design Plan



Huff & Huff, Inc.

R194

Harrison St

Lexington St

Polk St

w

Figure 2 Analyzed Noise Wall Location Map -290 (IL56/Butterfield Rd to Racine Ave) Cook County, Illinois Sheet 14 of 18 NRDG: Noise Reduction Design Plan

